Appendix 70 to

THE HISTORY OF SCOUTING IN SOUTH GEORGIA

Appendix Updated on: January 25, 2018

Photographs, patches and other items from Scout Expeditions to the Okefenokee Swamp

The written history of the Boy Scout expeditions to the Okefenokee Swamp can be found in Chapter 2 of *The History of Scouting in South Georgia*

1943 Region 6 Camporee



At Christmas of 1943, Chehaw Council, Suwannee River Area Council, and Northeast Georgia Council all attended a Region 6 sponsored campout in the Okefenokee Swamp. Chehaw Council continued with a long history of Okefenokee Swamp camping extending into the 1970s when the State Park Service prohibited even the scouts from camping on Billy's Island.

The neckerchief slide was given to Mike Greene by Ralph Ellis who also gave Mike Greene the photo on the next page and provided the history of the Chehaw Council scouts who attended the camporee. The slide might have been given to the scouts attending the Region 6 camporee since no evidence of a Chehaw Council camporee was found.

Mr. Ellis was not sure.

The neckerchief slide and its Indianhead design was a stock national BSA design as other councils produced slides with the same design around this time. The neckerchief slide is made of thin leather and has two rivets holding it together on the back.



At Christmas of 1943, Chehaw Council, Suwannee River Area Council, and Northeast Georgia Council all attended a Region 6 sponsored campout in the Okefenokee Swamp. The photo is of some of the boys at the only house left standing on Billy's Island. The Chehaw Council contingent consisted of one scout from Troop 21 in Americus and the rest of the scouts were from Ashburn.

(Photo from Ralph Ellis. Used by permission).

OKEFENOKEE EXPEDITION PATCHES FROM CHEHAW COUNCIL

Four variations of the patch given to scouts from Chehaw Council in the 1960s and 1970s.



CP 102 (58mm x 82 mm, Dark Sky)



CP 102 (58mm x 82 mm, Regular Sky)



 $CP\ 103\ (80mm\ x\ 97\ mm)\ Regular\ Letters$



 $CP\ 103\ (80mm\ x\ 97\ mm)$ Thick Letters

OKEFENOKEE EXPEDITION PATCHES FROM OTHER COUNCILS



Atlanta Area Council 1950 Expedition



Atlanta Area Council 1951 Expedition




Atlanta Area Council 1961 Expedition



Troop 96 most likely from Central Georgia Council.



Okefenokee Swamp Expedition



Okefenokee Swamp - No "Expedition"



Okefenokee Swamp Expedition



STEPHEN C. FOSTER STATE PARK

Photos from the entrance to the swamp from Fargo, Georgia was through the Stephen C. Foster State Park.



Park Headquarters

(Photos from J. Hubert Greene. Used with permission)




Chehaw Council launching into the Canal at Park Headquarters that led to the Suwannee River. Photo is most likely from the 1971 trip.



The Canal to the Suwannee River. Photo is most likely from the 1971 trip.

BILLY'S ISLAND IN 1973

Photos from Billy's Island in 1973 which was the last year that the State Park allowed camping on Billy's Island. These are photos are of Troop 20 which camped from March 22 to March 24, 1973.



Most likely a "Coon Patrol"

(Left to Right: Billy Shattles, Ben Andrews, Lee Sheppard, Unknown, Unknown, Bill Wages)



Above is the reason why "Coon Patrols" at night were needed. After years of scavenging scouts camping on Billy's Island, hundreds of raccoons were very, very good at stealing food even from metal coolers strung between trees. Several years after the State Park stopped all camping on Billy's Island (mid-1970s) a disease killed all of the raccoons.





One of the thousands of gators

At night hundreds of gators could be seen in the swamp surrounding Billy's Island. Their eyes glowed orange and they grunted. The sight was one that no scout ever forgot. As there was no edge to the island - only an ever watery soil until it was nothing but water, scouts did not have to be told not to venture near the swamp edge at night. In all the writers' years of going to the swamp only a scoutmaster got lost at night.




Another Gator


(Photo from Gerald Findley. Used with permission)

THE TOWN ON BILLY'S ISLAND

A town of over 700 persons was located on Billy's Island in the 1930s for the purpose of cutting the timber in the swamp. The village included a railroad, which came in from Fargo to the west and featured a turnaround for the trains. The town was large enough to have its own theater. Souvenir hunting was a favorite activity of the young scouts who thought they were finding the items for the first time. They did not realize that the items had been found by scouts for years. The key was that there was no way to get the items off the island as the island was deep in the swamp. We had to canoe or boat in and out and space was limited to just their packs which were already full.



The whistle was to blow if you got lost. We all wore them. Ben Andrews is the scout.



Billy Shattles is the scout.



Martin Peacock is the scout.



Lee Sheppard is the scout.



Scout is unknown.