
## Appendix 66 to


## THE HISTORY OF CHEHAW COUNCIL

## Land Grant, Grant Plat and Early Deeds of Camp Shehaw




The Land Grant issued to John Mathis for Land Lot 123 of the 27<sup>th</sup> Land District of the 1<sup>st</sup> Section of Lee (now Sumter) County, Georgia. (The poor scan quality and the gaps are from the microfilm)

Mr. Mathis won on his extra draw awarded to honorably discharged veterans of the Revolutionary War. The below enlargements show the first use of this name on the Grant followed by "Rev Sol" indicating that he won on the soldier's draw. The bottom enlargement shows only his name followed only by "his". "His" had to be written in as it could have been "her" as women were given draws as well.





The hand written text reads "John Mathis, Rev Sol of Jordan's District Washington County his"



The hand written text reads "John Mathis his"

The Grant is signed December 12, 1829, fully 2 years after the he won the property. Each Land Grant was preprinted but was completed by hand and was accompanied by a hand drawn full page size plat of the Land Lot won. Each was then signed by the Governor and tied with a ribbon, the ends of which were sealed with a leather and wax seal pressed with the State of Georgia seal. In some of the Land Lotteries as many as 44,000 grants were issued and many winners waited over 5 years to receive the actual signed Land Grant before they could then sell the land.





The creek entering from the top west is the Muckalee Creek. The creek entering from the top right is labeled Muckaloochee Creek (k/n/a Parker's Mill Creek) which now feeds and flows through Lake Collins. According to the plat they merge in a swamp on the south end of the land lot. The other words around the border correspond to the dots on the border and represent the type of tree into which the surveyor blazed the line.

198 Georgia This Judenture made the fifth day of Mashington County 3 February in the year of our Lord one thous - and eight hundred and thirty four between John Mathews of the County and State aforesaid of the one hast and Joseph Burnes of the state and County of Jurges of the other part, tretrufithe that the said John Mathewas for aid in con-. sideration of the sum of two hundred dolcars to him in handhaid at and before the sealing and delivery of these presents the receipt where of is hereby actin ow led god hath granted bargained told und Conveyed, and do by these present, grant targuin sell and convey unto the said for the Burnes his hiers and afigns ale that Fract or parcel of land situate lying and hing in the country of Les at the time of Survey in the twenty swents district - 19123) one hundred and twenty three outthe Waters of muchalice count Containing hos hundred two and a half acres, granted to John Mathews this eleventh day of December 1829 having such shape form and marks as will more fully appear by reference to a peat of the vane, To have and to hold vais Tract or lot of land together with ale and singular the rights mun best and apperstenances thereof whateveror unto the said week Burnes his hiers and apigus to his & their own proper use built and behorf forever in fer simple au. the said John Mathews for himself his heirs exce utors & administrators the said bargained primises unto the vaid Joseph Burnes his heirs and apigns wife Warrant & forever defend the right & title thereof against themselves, and against the claims of ale other persons whatever On Witness Ulhercof the said John eleather hath hereunto set his hand I deal the day and date above Writien Her lines interelined about our hundred and twenty three John Mathins ( 1.8. ) Signed Vealed and delivered in prisuce of Janus Gainer John N New tow J. P.

Gertes office Superior Court

28th day of ortober A. A. 1805 Jacob M Colot

F-432

(Veil

N-588

State of Lexas I know all men by their present that I milion Hubert
Poll to Shave this day nominated constituted and appointed fought
A Survey of the above count and state my true and lowful attorney
to make for me and in my name good and lawful titles to gerse
Stanford to a certain tract-of Land lying in the 2? "dist originally
be now should county beorgin containing eight hundred a cres
of land on the North Side of Henerieus whereon I formerly lived
the neuron of one of the lots whereon the house is Literated is theren
by No. 125, the Said tract is composed of lots and fractions of lots
of land, whon his payment of all the notes which he gave for Said
land December 22 1861
William Neibert
Whites & N Justine
Theory of Stand

Recorded the above power of attorny June 6 1862

Georgia This Industrie made this the third day of June in the Sunter bounts Syear & ghteen hundred and Light two between William Hubert of the County of Polis State of vexas of the first hart and fire ford of the Said County of Sunter of the Second frant : Withers the that the Said William Subert. for and in consideration of the Sun of Six Thousand dollars to him in hand paid by the Said Jeer Stanfor the recept whereof is hereby action owledged, does by their presents, give grant bargain. Sell and convey unto the Said Jusce Stanford his heirs and assigns four certain lots of land, and a fraction of a lot of this facility more or less. The Evad from Americas to Claville being the line on the last-mentioned lot all of Said lots and part of lot Containing Eight hundred and forty acres more or less and lying & being in the twenty Seventhe district of Originally Lee how Suntar Cours adjoining the lands of William W Barlow on the Gast. Ranneys Estate land on the north. James I. Guery lands on the South and west, To have and to hold the above bargained premises to the Said ferre Stanford his hein and assigns forever in fer simple. together with all the privileges theretoin any wise appartaining and the Said William Nubert will and his heirs executors and administrators shall the Said properly to the Said Jesse Stanford his hein executors and administrators forever warrant and defend ogainst the lawful demands of all persons whatever. In testimony whereof the Said William Hubert has hereto Let his hand and Seal the day and year above written by Joseph A. S. Jurus his attorney in fact? attorney in fact. by his attorney in fact Joseph & Surver f Lev Ir Bivins Jas & Nice g. S.6

Recorded the above Dud June 6" 1862 A.G. Ronal doon blush